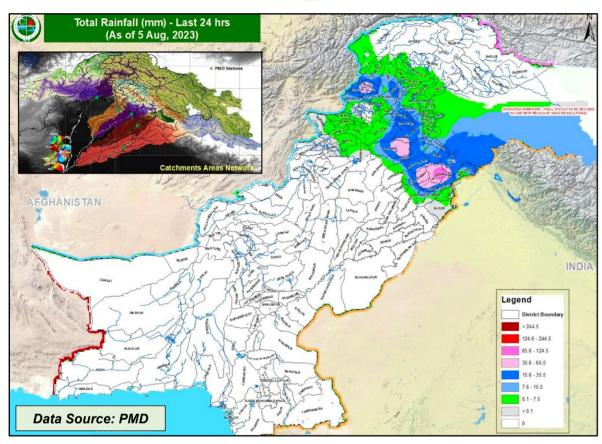


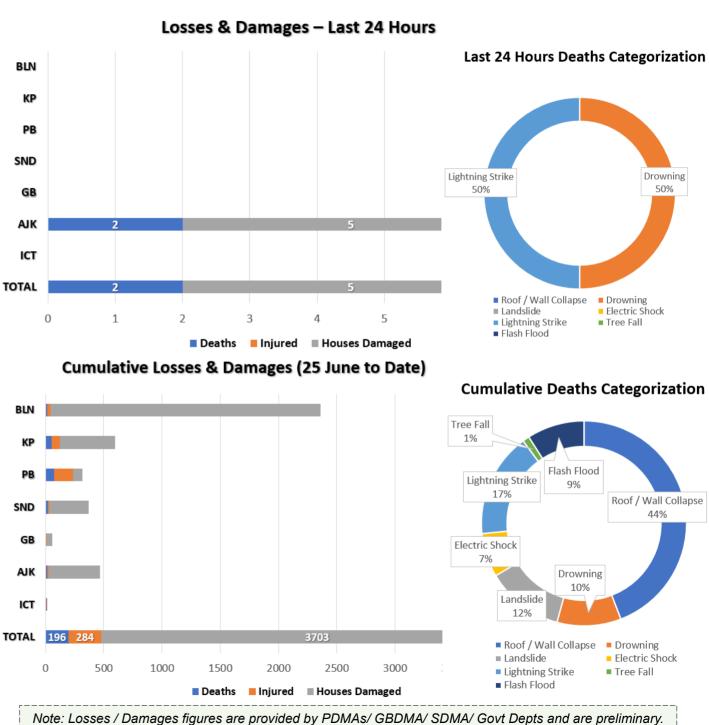
NDMA - MONSOON SEASON 2023 UPDATE NO. 58 (5 AUG - 1930)



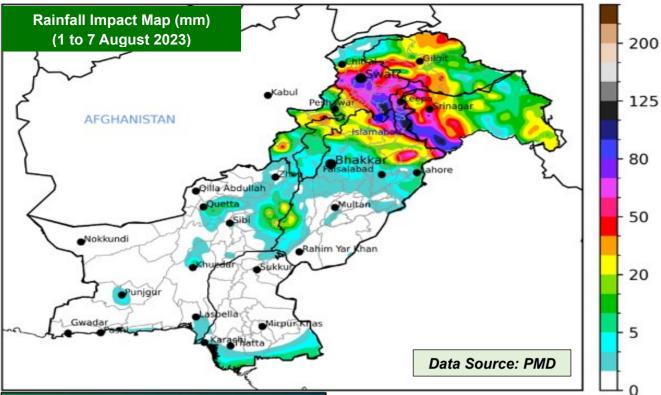


TOP RAINFALL RECORDED LAST 24 HOURS (MM)

- Balochistan. Nil
- Khyber Pakhtunkhwa. Buner 74, Lower Dir 54, Pashat 51, Khaar 34, Malam Jabba
 28, Kakul 8, Upper Dir 7, Balakot 7, Saidu Sharif 3, Tirah 2.
- <u>Punjab</u>. Gujranwala 102, Rawalpindi 56, Chakwal 51, Hafizabad 46, Sialkot 44,
 Mandi Bahauddin 35, Gujrat 20, Mangla 17, Murree 13, Jhelum 5.
- Sindh. Nil
- Gilgit-Baltistan. Babusar Trace.
- AJK. Barnala 21, Bandi Abbaspur 8, Dhulli 2, Haraman 2, Muzaffarabad 1, Rawalakot 1.
- ICT. Bokra 67, Saidpur 46, Golra 45, Zero Point 24, Airport 23.



2/2



FFD Discharge Report Recorded at: 05-Aug-2023 18:00 PST

River	Site	Inflow		Outfle	ow
Indus	Tarbela	230,000	~	157,100	NORMAL
	Kalabagh	236,468	~	228,468	NORMAL
	Chashma	243,625	>>	236,925	NORMAL
	Taunsa	163,639	~	148,439	NORMAL
	Guddu	261,400	W	230,041	LOW
	Sukkur	370,050	*	319,540	LOW
	Kotri	228,583	>=>/	189,238	NORMAL
Kabul	Nowshera	46,900	~	46,900	NORMAL
Ha e luma	Mangla	54,000	W	10,000	NORMAL
Jhelum	Rasul	8,441	n a r-	5,341	NORMAL
	Marala	87,612	~/	59,689	NORMAL
	Khanki	66,263	M	58,728	NORMAL
Chenab	Q.Abad	61,264	N.	51,264	NORMAL
	Trimmu	55,082	~	47,462	NORMAL
	Panjnad 159,5	159,504	VC.	145,404	NORMAL
	Jassar	22,300	>>	22,300	NORMAL
Devi	Shahdara	29,314	M	29,314	NORMAL
Ravi	Balloki	49,480	~	31,730	NORMAL
	Sidhnai	33,097	>>	16,497	NORMAL
	GS Wala	55,900	\rightarrow	55,900	NORMAL
Sutlej	Sulemanki	69,299	*	57,931	LOW

66,643

65,743

RESERVOIR LEVELS (0600 hrs)							
Det	ails	Tarbela	Mangla				
MCL	(Feet)	1,550.0	1,242.0				
Dead Lev	vel (Feet)	1,402.0	1,050.0				
Water Le	vel (Feet)	1543.50	1233.65				
Change L	ast 24hrs	+1.21	+0.75				
Live	Max	5.809	7.356				
Storage (MAF)	Present	5.435	6.701				
Change L	ast 24hrs	+0.069	+0.059				
% Dam	Filled	93.56	91.09				
Change L	ast 24hrs	+1.19	+0.8				

FORECASTED IMPACT NEXT 24 HOURS

- Low Level Flooding to continue in River Indus at Guddu & Sukkur and River Sutlej at Sukemanki & Islam.
- Rain-Wind-Thundershowers with isolated heavy falls are expected in: -
 - Khyber Pakhtunkhwa (Galliyat, Chitral, Dir, Swat, Shangla, Buner, Mansehra, Kohistan, Abbottabad, Haripur, Peshawar, Mardan, Swabi, Nowshera, Kurram, Lakki Marwat, Kohat, Dera Ismail Khan, Bannu, Karak and Waziristan)
 - Punjab (Murree, Rawalpindi, Attock, Chakwal, Jhelum, Mandi Bahauddin, Hafizabad, Gujranwala, Gujrat, Sialkot, Narowal, Lahore, Sheikhupura, Kasur, Mianwali, Sargodha, Khushab, Faisalabad, Toba Tek Singh, Jhang and Bhakkar)
 - o Gilgit Baltistan (Diamer, Astore, Ghizer, Skardu, Hunza, Gilgit, Ghanche and Shigar)
 - State of AJ&K (Neelum, Muzaffarabad, Poonch, Hattian, Bagh, Haveli, Sudhnoti, Kotli, Bhimber and Mirpur)
 - o Islamabad Capital Territory
- Increased flows in local nullahs / streams of KP (Chitral, Dir, Swat, Kohistan, Shangla, Buner, Mansehra, Abbottabad), Punjab (Rawalpindi), GB, AJ&K and ICT.
- Urban flooding in vulnerable areas of Punjab (Islamabad, Gujranwala, Lahore, Faisalabad),
 Khyber Pakhtunkhwa (Peshawar) and ICT.
- Flash flooding and landsliding in hilly / mountainous regions of KP, Punjab, GB, AJ&K (as indicated above).
- Flows in rivers and streams of Gilgit Baltistan likely to increase and high probability / risk of GLOF incident in vulnerable mountain valleys.

GUIDANCE ISSUED

- City / District Administrations are to ensure contingency traffic plans for areas vulnerable to flooding in urban centres, (as indicated above) catering for prompt de-watering operations in flooded areas.
- PDMAs to undertake regular public awareness on all media channels / social media to maximise general
 public's knowledge on risks associated with monsoon season; heavy rains, urban flooding, flash flooding,
 landslides, etc.
- PDMAs to ensure early warning & prompt response in vulnerable areas in light of wind-thundershowers and possibility of heavy falls (in areas indicated above), increased river flood flows and flash flooding.
- PDMA Balochistan & Punjab to ensure early warning, prompt evacuation and response in vulnerable low-lying areas adjacent to nullahs / hill torrents (in areas indicted above).
- PDMA Sindh to ensure all necessary measures undertaken in light of Low Flood Levels at River Indus and Sutlej.
- GBDMA to ensure all necessary measures are undertaken to mitigate / prepare against GLOF incidents.
- NHA / FWO / Local C&W Depts to ensure pre-placement of machinery and timely restoration of damaged road linkages.
- Rescue Services, Armed Forces and leading NGOs / CSOs to ensure availability of personnel / equipment
 in the indicated areas & be on stand-by for rapid response.