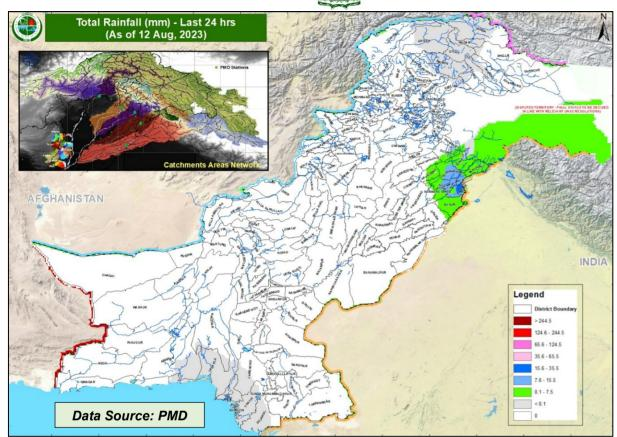
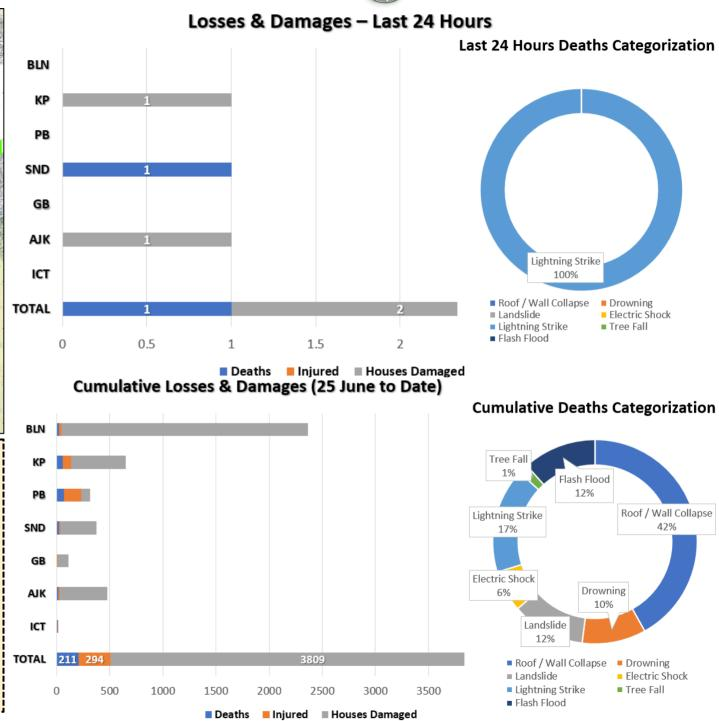
NDMA – MONSOON SEASON 2023 UPDATE NO. 72 (12 AUG – 1930)



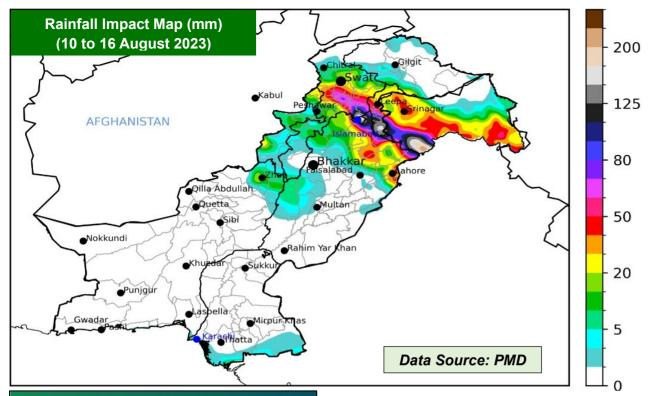
TOP RAINFALL RECORDED LAST 24 HOURS (MM)

- Balochistan. Nil
- Khyber Pakhtunkhwa. Nil
- Punjab. Lahore 27, Gujranwala 14, Narowal 1
- Sindh. Karachi Trace
- <u>Gilgit-Baltistan</u>. Babusar 1, Bagrote *Trace*, Gilgit *Trace*
- State of AJ&K. Bandi Abbaspur 1, Dhulli 1
- ICT. Nil



Note: Losses / Damages data is provided by PDMAs/ GBDMA/ SDMA/ Govt Depts and are preliminary.





FFD Discharge Report Recorded at: 12-Aug-2023 18:00 PST

NonaLucica ²	Recorded	at: 12-Aug-202:	3 18:00 P	ST	
River	Site Tarbela	Inflow		Outflow	
		231,000	→	155,200	NORMAL
Indus	Kalabagh	255,404	~	247,404	NORMAL
	Chashma	208,887	~	183,987	NORMAL
	Taunsa	207,953	>>	189,853	NORMAL
	Guddu	283,081	W	251,269	LOW
	Sukkur	236,997	7	182,597	NORMAL
	Kotri	193,270	W	153,065	NORMAL
Kabul	Nowshera	40,800	-	40,800	NORMAL
Jhelum	Mangla	33,000	~	10,000	NORMAL
	Rasul	8,491	~	5,341	NORMAL
Chenab	Marala	73,130	~/	43,630	NORMAL
	Khanki	52,550	M	44,550	NORMAL
	Q.Abad	41,394	W/	31,394	NORMAL
	Trimmu	54,255	W	42,381	NORMAL
	Panjnad	76,591	10m	61,091	NORMAL
Ravi	Jassar	16,700	>>	16,700	NORMAL
	Shahdara	32,861	~	32,861	NORMAL
	Balloki	41,045	\rightarrow	18,195	NORMAL
	Sidhnai	23,163	1	5,763	NORMAL
Sutlej	GS Wala	29,000	\rightarrow	29,000	NORMAL
	Sulemanki	56,162	\	43,095	NORMAL
	Islam	39 229	w	37 246	NORMAL

RESERVOIR LEVELS (0600 hrs)							
Det	ails	Tarbela	Mangla				
MCL	(Feet)	1,550.0	1,242.0				
Dead Lev	vel (Feet)	1,402.0	1,050.0				
Water Le	vel (Feet)	1549.22	1238.75				
Change L	ast 24hrs	-0.78	+0.60				
Live	Max	5.809	7.356				
Storage (MAF)	Present	5.764	7.096				
Change L	ast 24hrs	-0.045	+0.046				
% Dan	n Filled	99.22	96.46				
Change L	ast 24hrs	-0.78	+0.62				

FORECASTED IMPACT NEXT 24-48 HOURS

- Rain-wind thundershowers with a few moderate to heavy falls expected at
 - Khyber Pakhtunkhwa (Galiyat, Chitral, Dir, Swat, Shangla, Buner, Mansehra, Kohistan, Abbottabad, Haripur, Peshawar, Mardan, Swabi and Nowshera)
 - Punjab (Murree, Rawalpindi, Attock, Chakwal, Jhelum, Mandi Bahauddin, Hafizabad, Gujranwala, Guirat, Sialkot, Narowal, Lahore, Kasur and Sheikhupura)
 - o Gilgit Baltistan (Diamer, Astore, Ghizer, Skardu, Hunza, Gilgit, Ghanche and Shigar)
 - State of AJ&K (Neelum Valley, Muzaffarabad, Poonch, Hattian, Bagh, Haveli, Sudhnoti, Kotli, Bhimber and Mirpur)
 - o Islamabad Capital Territory
- · Rain-wind thundershowers expected at
 - o Balochistan (Musakhel, Barkhan, Zhob, Kalat and Khuzdar)
 - Khyber Pakhtunkhwa (Kurram, Lakki Marwat, Kohat, Dera Ismail Khan, Bannu, Karak and Waziristan)
 - Punjab (Mianwali, Sargodha, Khushab, Faisalabad, Toba Tek Singh, Jhang, Bhakkar, Dera Ghazi Khan and Rajanpur)
- Hot and Humid weather with Light Rain / Drizzle expected in Coastal Areas of Sindh
- Flash flooding and landsliding in hilly / mountainous regions of KP, Punjab and AJ&K (as indicated above).
- Moderate to heavy falls may increase water flows in local nullahs / streams (as indicated above).
- Moderate to heavy rains may cause urban flooding in vulnerable urban areas of Islamabad, Rawalpindi, Peshawar, and Lahore.
- **Dust storm / wind-thunderstorms & heavy falls may cause damage to loose structures** such as electrical poles, solar panels, hoardings, tall trees and under construction buildings.
- Flows in rivers and streams of Gilgit Baltistan likely to increase and high probability / risk of GLOF incident in vulnerable mountain valleys.

GUIDANCE ISSUED

- PDMAs to ensure early warning & prompt response in vulnerable areas in light of windthundershowers and possibility of heavy falls (in areas indicated above), increased river flood flows and flash flooding.
- PDMAs to undertake regular public awareness on all media channels / social media to maximise
 general public's knowledge on risks associated with monsoon season; heavy rains, urban flooding,
 flash flooding, landslides, etc.
- City / District Administrations are to ensure contingency traffic plans for areas vulnerable to flooding
 in urban centres, (as indicated above) catering for prompt de-watering operations in flooded areas.
- PDMA Khyber Pakhtunkhwa, PDMA Punjab & SDMA to ensure early warning, prompt evacuation
 and response in vulnerable low-lying areas downstream Tarbela & Mangla Dams in-case of any
 emergent water discharges or flooding situation in light of present reservoir levels.
- **GBDMA** to ensure all necessary measures are undertaken to mitigate / prepare against **GLOF** incidents.
- NHA / FWO / Local C&W Depts to ensure pre-placement of machinery and timely restoration of damaged road linkages.
- Rescue Services, Armed Forces and leading NGOs / CSOs to ensure availability of personnel / equipment in the indicated areas & be on stand-by for rapid response.