MOST IMMEDIATE / BY FAX



F.2 (E)/2024-NDMA (MW/ Weather Advisory)

Government of Pakistan Prime Minister's Office National Disaster Management Authority (HQ) Main Murree Road Near ITP Office, Islamabad

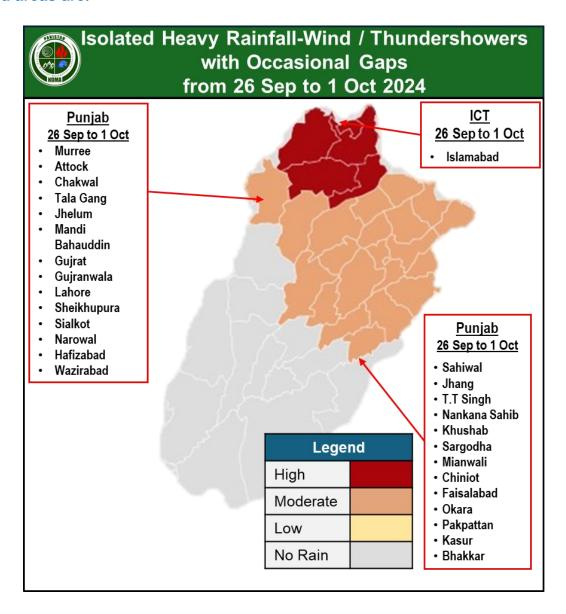


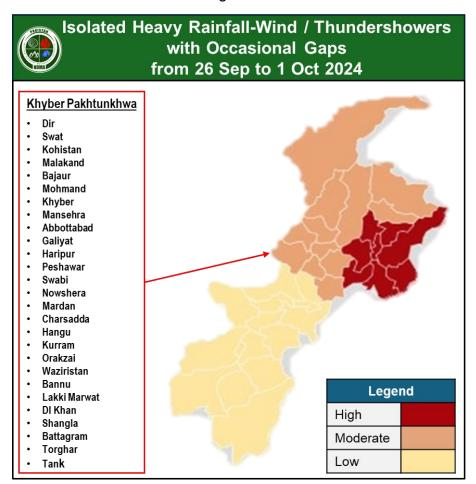
Dated: 23 September 2024

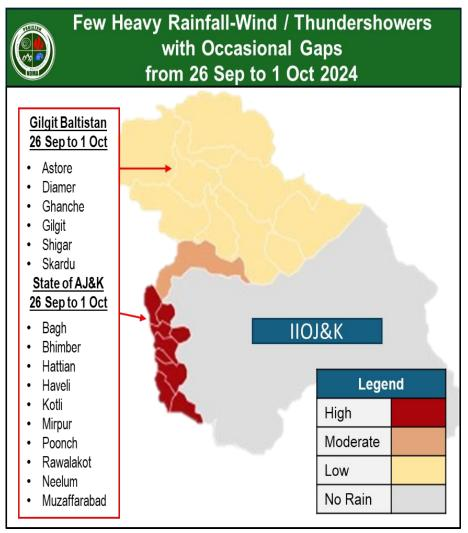
Subject: <u>Isolated Heavy Rainfall-Wind / Thundershowers with Occasional Gaps from</u>

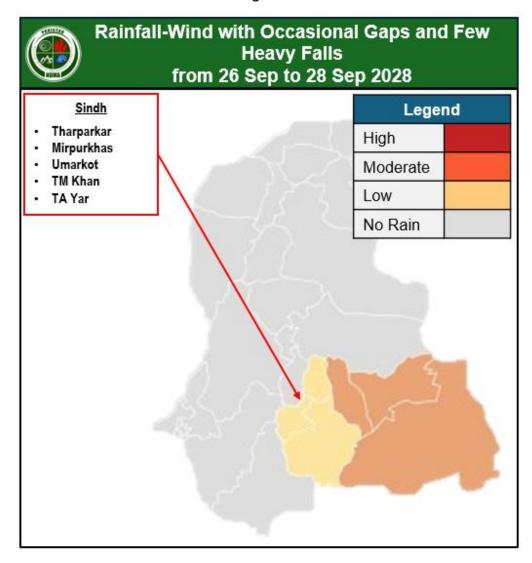
26 September to 1 October 2024

Moist currents are likely to penetrate in upper parts of the country from 25th September. A westerly wave is also likely to approach upper parts on 26th September and is likely to remain in parts of country till 1st October 2024. Under the said weather system following are the likely impacted areas are: -









2. Under the influence of this weather system, following are likely impacts: -

a. Punjab / Islamabad Capital Territory

- (1) Heavy rains may trigger Landslides in Murree and hilly areas from 26th September to 1st October 2024.
- (2) Rainfall with chances of heavy falls may generate flash / urban flooding in municipalities / local nullahs / streams and river tributaries.
- (3) Windstorms may damage crops, loose structures, etc.
- (4) Thunderstorms to increase risk of lightning strikes.
- (5) Electricity / other utility services may get disrupted.
- (6) General public is advised to be aware of loose structures like billboards, electrical poles, solar panels, hoardings, etc.

b. KP, Galiyat, GB and State of AJ&K

- (1) Heavy Downpour may cause urban flooding in low lying areas Nowshera and Peshawar from 26th September to 1st October 2024.
- (2) Heavy rains may trigger Landslides in Galiyat, Mansehra, Kohistan, Chitral, Dir, Swat, Shangla, Buner, Kashmir and Gilgit-Baltistan from 26th September to 1st October 2024.

- (3) Electricity / other utility services may get disrupted.
- (4) **Heavy Rainfall** may generate **flash flooding** in local nullahs / streams and river tributaries.
- (5) Windstorms may damage crops, loose structures, etc.
- (6) Thunderstorms to increase risk of lightning strikes.
- (7) General public is advised to be aware of loose structures like billboards, electrical poles, solar panels, hoardings, etc.
- (8) Tourists are advised to remain cautious during the spell and check weather updates before traveling.
- (9) Rainfall may cause flash flooding in local nullahs.
- (10) Landslides / mudslides may lead to potential road blockages.
- (11) Windstorms may damage crops, loose structures, etc.
- (12) Thunderstorms to increase risk of lightning strikes.
- (13) Electricity / other utility services may get disrupted.
- (14) General public is advised to be aware of loose structures like billboards, electrical poles, solar panels, hoardings, etc.
- 3. In this regard, all concerned Federal Ministries / Departments, respective Provincial Governments, their line departments including PDMAs / GBDMA / SDMA / ICT Administration, DDMAs / local administrations, municipal authorities of major metropolises are advised to **ensure following along with any other measures deemed necessary**:
 - a. Aspects for Mass Awareness / Enforcement
 - (1) During thunderstorms and to avoid **lightning strike do not do the following:**-
 - (a) Do not stand close to telephone or electric pylons.
 - (b) Do not use landline telephones and any metal / wiring that is not grounded.
 - (c) Do not take cover under trees.
 - (d) Move away from drainage canals and pondages.
 - (e) Move indoors or seek shelter in a dry place.
 - (2) Travellers / tourists are advised to: -
 - (a) Plan travels to picnic and tourist spots considering weather and traffic conditions.
 - (b) Properly dispose of garbage at designated areas to prevent clogging of drainage systems.
 - (c) Avoid overcrowding picnic and tourist spots and ensure personal safety.
 - (d) Keep children away from **nullahs** / **potholes** / **drainage lines** to avoid accidents.

Page **5** of **10**

- (e) Wear weather appropriate clothing.
- (f) Keep adequate supply of clean drinking water.
- (3) Do not risk crossing any **drain** or **road overtopping** with **water flow**. Wait for flows to normalise and prioritise / ensure safety.
- (4) Do not risk entering a ponded under-construction road.
- (5) Do not take / allow children close to ponds / stagnant water, water drainage lines or any place where potholes are present.
- (6) Sensitize all concerned on risks posed by venturing into water channels and crossing nullahs during flash floods.
- (7) Do not handle / repair any electrical equipment, especially with exposed lines to preclude risk of electrocution during rainfall / thunderstorms and water pondage.
- (8) Avoid staying in weak structures. In case of intense rain, seek shelter in safe places such as schools, government buildings, or any concrete buildings.

b. **DDMAs / Local Administrations / DM Responders**

- (1) Stoke pile up to three weeks supply that includes ration, fuel and medicine at likely choke points/ landslide vulnerable areas.
- (2) Activation and deputation of duty staff for **round-the-clock monitoring** through Emergency Operation Centres (**EOCs**).
- (3) Collect and share the **latest information** with line departments, **provincial**, and **national authorities**.
- (4) Disseminate advisories, alerts, and guidelines to all concerned.
- (5) Generate Situation Reports (SITREPs) to cover any major incidents / developments.
- (6) Civic Agencies and Rescue Services (1122 / Fire Brigade / Ambulance / Civil Defence) to remain alert and have sufficient emergency response personnel and equipment during the forecasted holiday period.
- (7) Alert masses living in low-lying areas to exercise extra caution and activate community-based alert systems.
- (8) Limit the number of tourists allowed entry to picnic and tourist spots to avoid overcrowding.
- (9) Regulate **traffic** at **picnic** and **tourist spots** to ensure a smooth flow and **prevent congestion**.
- (10) Provision of POL for backup generators at water pumping stations and timely pre-placement of dewatering pumps to respond to urban flooding in cities.

- (11) Secure loose structures including billboards / hoardings / solar panels from effects of windstorms / thundershowers.
- (12) Under advised of local administration and LEAs, restrict seasonal nullah crossings.

c. PDMAs / SDMA / GBDMA / ICT Administration

- (1) Coordinate with respective PDMAs to align local efforts with provincial strategies and guidelines.
- (2) Activate / ensure staffing of HR in EOCs for effective coordination and response.
- (3) Establish a streamlined and efficient communication channel to ensure timely dissemination of weather forecasts, advisories, and alerts to local administrations and the public.
- (4) Ensure flow of information among all stakeholders is accurate, timely, and effectively coordinated.
- (5) Ensure **enforcement** / **dissemination** of **mitigative** / **preparedness** / response **guidelines** to **all** concerned.
- (6) Ensure pre-placement of heavy earth moving machinery at chokepoints / at-risk regions for managing landslides and restoration of roads.
- (7) Coordinate with Local Administrations / Line Departments to **proactively provide necessary resources** / HR and support during emergency situations.
- (8) Ensure adequate stocking of resources / machinery / relief within provincial and district capacities. Additionally, ensure availability of resources specific to ongoing seasonal hazards.
- (9) Conduct **detailed risk / impact / vulnerability assessments** at UC to District level and tailor disaster response mechanisms accordingly.
- (10) Maintain a **comprehensive database** of **vulnerable populations** and critical infrastructure within the jurisdiction.
- (11) Ensure rapid damage and needs assessments follow major incidents.

d. Federal Ministries / Departments

- (1) Ensuring interagency coordination and information sharing for monitoring and handling emergencies.
- (2) Raise mass awareness through respective platforms relevant stakeholders about seasonal hazards.
- (3) Direct LEAs, NH&MP and line departments to regulate traffic flow, advised travellers / tourists regarding likely situations / dangers and safety measures.

Page **7** of **10**

- (4) Issue necessary instructions to departments, such as NHA, FWO and C&W for immediate restoration of roads in case of any blockage / obstruction / closures and preplacing of necessary emergency equipment at vulnerable / strategic locations.
- (5) Ensure **strict** and **proactive monitoring** of the **movement** around/ in close vicinity of nullahs and water channels to **avert possibilities** of **drowning**.
- 4. In case of any eventuality, twice-daily updates be shared with NDMA.

5. With the request for wider circulation and public awareness.

(Hammad Sadig Kana) Director (Response)

Tel No: 051-9030924 Fax No: 051-9030729

DISTRIBUTION LIST

To: Secretary, Ministry of Interior, Islamabad

Secretary, Ministry of National Health Services, Regulation & Coordination, Islamabad

Secretary, Ministry of Information & Broadcasting, Islamabad

Secretary, Ministry of Climate Change, Islamabad

Secretary, Ministry of Communications, Islamabad

Secretary, Ministry of Water Resources, Islamabad

Secretary, Ministry of National Food Security & Research, Islamabad

Secretary, Ministry of Energy, Islamabad

Secretary, Aviation Division, Islamabad

Secretary, Ministry of Defense, Islamabad

Chief Secretary, Government of Balochistan, Quetta

Chief Secretary, Government of Khyber Pakhtunkhwa, Peshawar

Chief Secretary, Government of Punjab, Lahore

Chief Secretary, Government of Sindh, Karachi

Chief Secretary, Government of Gilgit Baltistan, Gilgit

Chief Secretary, State of AJ&K, Muzaffarabad

Director General, Pakistan Meteorological Department, Islamabad

Director General, Pakistan Civil Aviation Authority, Karachi

Chairman, Federal Flood Commission (FFC), Islamabad

Chairman, National Highway Authority (NHA), Islamabad

Chairman, WAPDA, Lahore

General Manager, Tarbela Dam Authority

General Manager, Mangla Dam Authority

Director General, PDMA Balochistan, Quetta

Director General, PDMA Khyber Pakhtunkhwa, Peshawar

Director General, PDMA Punjab, Lahore

Director General, PDMA Sindh, Karachi

Director General, GBDMA, Gilgit

Director General, SDMA AJ&K, Muzaffarabad

Director General, Rescue 1122 Balochistan, Quetta

Director General, Rescue 1122 Khyber Pakhtunkhwa, Peshawar

Director General, Rescue 1122 Punjab, Lahore

Director General, Rescue 1122 Sindh, Karachi

Director General, Rescue 1122 Gilgit Baltistan, Gilgit

Director General, Rescue 1122 AJ&K, Muzaffarabad

Chief Commissioner, Islamabad Capital Territory

Deputy Commissioner, Islamabad Capital Territory

Principal Information Officer, Press Information Department, Islamabad

Headquarters, Frontier Works Organization (FWO), Rawalpindi

Headquarters, National Highways & Motorway Police, Islamabad

Headquarters, National Electric Power Regulatory Authority, Islamabad

Headquarters, National Transmission & Dispatch Company (NTDC), Islamabad

Headquarters, Pakistan Railways, Lahore

Cc: Secretary to Prime Minister, Prime Minister's Office, Islamabad

Secretary, Cabinet Division, Islamabad

Joint Crises Management Cell, Joint Staff Headquarters, Chaklala Cantt

Military Operations Directorate (MO-4), General Headquarters, Rawalpindi Cantt

ACNS (Operations), Naval Headquarters, Islamabad

ACAS (Operations), Air Headquarters, Islamabad

Headquarters, Pakistan Maritime Security Agency (PMSA), Karachi

Headquarters, Pakistan Coast Guards (PCG), Karachi

PMD Press Release



Government of Pakistan Ministry of Aviation (Aviation Division) Pakistan Meteorological Department Sector: H-8/2, Islamabad.

NWFC-5(10A)/2017/93

Press Release:

Date: 20th September, 2024 Time: 16:30PST

Rain-wind/thundershower predicted in upper/central parts from 26th September to 01st October, 2024.

Met office predicted that moist currents from Bay of Bengal are likely to penetrate in upper parts from 25th September. A westerly wave is also likely to approach upper parts on 26th September. Under the influence of these weather systems:

Khyber-Pakhtunkhwa; Rain-wind/thundershower (with isolated heavyfalls) are expected in Chitral, Dir, Swat, Kohistan, Shangla, Battagram, Mansehra, Abbottabad, Haripur, Buner, Malakand, Bajaur, Mohmand, Khyber, Peshawar, Swabi, Nowshera, Mardan, Charsadda, Kurram, Orakzai, Kohat from 26th September (evening/night) to 01st October while in Hangu, Bannu, Lakki Marwat, Waziristan and Dera Ismail Khan from 27th September to 01st October with occasional gapes.

Punjab/Islamabad: Rain-wind/thundershower (with isolated heavyfalls) are expected in Islamabad/Rawalpindi, Murree, Galliyat, Attock, Chakwal, Tala Gang, Jhelum, Mandi Bahauddin, Gujrat, Gujranwala, Lahore, Sheikhupura, Sialkot, Narowal, Hafizabad, Wazirabad from 26th September (evening/night) to 01st October while in Sahiwal, Jhang, Toba Tek Singh, Nankana Sahib, Khushab, Sargodha, Mianwali, Chiniot, Faisalabad, Okara, Pakpattan, Kasur and Bhakkar from 27th September (night) to 01th October.

Kashmir: Rain-wind/thundershower is expected in Kashmir (Neelum valley, Muzaffarabad, Rawalakot, Poonch, Hattian, Bagh, Haveli, Sudhanoti, Kotli, Bhimber, Mirpur) from 26th September to 02nd October.

Gilgit-Baltistan: Rain-wind/thunderstorm is expected in Gilgit-Baltistan (Diamir, Astore, Skardu, Gilgit, Hunza, Ghanche, Shigar) from 26th September to 02nd October.

Balochistan: Hot and dry weather is expected in most parts of the province.

Sindh: Hot & Dry weather is expected in most parts of the province. However, Rain wind thunderstorm is expected at isolated places in Mirpurkhas, Tharparker, Umerkot and adjoining areas from 26th to 28th September.

Possible Impacts and advises:

- Heavy rains may increase flow in local nullas/streams in Murree, Galliyat, Mansehra, Abbottabad, Kohistan, Gilgit-Baltistan, Kashmir, Chitral, Dir, Swat, Shangla, Bajaur, Mohmand, Khyber, Nowshera, Swabi, Islamabad/Rawalpindi and Northeast Punjab during the forecast period.
- Heavyfalls may cause urban flooding in low lying areas of Islamabad/Rawalpindi, Gujranwala, Lahore, Sheikhupura, Kasur and Sialkot during the wet period.
- Landslides may disrupt roads in the vulnerable points of upper Khyber Pakhtunkhwa, Murree, Galliyat, Kashmir and Gilgit-Baltistan during the forecast period.
- Windstorm and lightning may affect damage weak structures like roof/wall of Kacha houses, electric poles, bill boards, vehicles, and solar panels etc. during the forecast period
- Farmers are advised to manage their activities keeping in view the weather forecast.
- Travellers and tourists are advised to remain extra cautious and manage their travelling according to weather conditions and avoid any untoward situation during the wet spell.

Note: All concerned authorities are advised to remain "ALERT" and take necessary measures to avoid any untoward situation. Any significant change will be updated accordingly.

For latest weather updates please visit: https://www.pmd.gov.pk/cn/

- Distributions:

 1. MS to PM, Islamabad

 2. PS to Minister for Aviation Division

 3. Secretary Aviation Division
- Secretary Aviation Division
 Chief See Punjab, KP, GB, Kashmir, Balochistan & Sindh
 Secretary Irrigation Punjab, KP, GB, Kashmir, Balochistan & Sindh
 Secretary Agriculture Punjab, KP, GB, Kashmir, Balochistan & Sindh
 Chairman NIMA
 Chairman NIHA

- IG Motorways DG's PDMA & SDMA
- Secretary MOCC & Water Resources
- Secretary National Food Security and Research

- Secretary National Food Security and Research Chairman FFC & IRSA Director to Minister for MOCC Chief Commissioner Islamabad Commissioner Rawalpindi Rescue 1122. Directors RMC's & Electronic and Print Media.

Spokesperson Ph 051-9250363-4



Government of Pakistan Ministry of Aviation (Aviation Division) Pakistan Meteorological Department

Sector: H-8/2, Islamabad.

NWFC-5(10A)/2017/93

<u>پلیموند</u>

26 ستبرے 10 اکتوبر تک بالائی/وسطی ملاقوں ش ایکر ھی اور کرج جک کے ساتھ بارش کی پیگلوئی

تحكد موسميات كى بينيك فى عطابن 25 ستبر سے مرطوب بوامي فلتى بكال سے ملك كے بالا فى علاقوں ميں واغل جو نے كاامكان ہے۔ جبد ايك مغربي لير 26 ستبر كوملك كے بالا فى حصوں ميں واغل بورى ہے۔ جس كے باعث:

میں بھٹر ان ایک میں میں میں میں ہوئے ہے دوران پر آل، دی سوات، کو بستان، شانگ ، بھرام، مانسپرہ ایب آ ہو، ہری پور، بونیر ، مالا کنٹ، باجوز، مجمد، خیبر، پشاور، صوافی، نوشیرہ مردان، چار سدہ کرم، اور کز کی، کو ہائے جیکہ 27 میں میں میں میں ہوئے وقعے ہے جھڑ آئھ می اور کرین چک کے ساتھ بارش کا امکان ہے۔ اس دوران چند مشالت پر موسلان حلد بارش می می مع تع

و برای برا می این می ای

سن میں اور کرتے ہوئے میں اور اور کی نیلم، مظفر آ ہوں راولا کوٹ، یو نچھ ، بٹیال، ہاٹی جو بلی، سدھنوتی، کو نلی، بھبر، میر پور) میں تیز ہواؤں اور کرتے چک کے ساتھ بارش کاامکان۔ اس دوران چند مقلات پر موسلادھار ہارش کی

الکت بانتان: 26 ستیر سے 102 کو برے ووران: لگات بلتتان (دیامیر ماستور ماسکر دو، لگات ، ہنزہ کھانے اور شکر) بش تیز ہواؤں اور کرن چک کے ساتھ بارش کا امکان۔

الديستان: صوبه كي بيشتر اضلاع بيل موسم كرم اور خشك ريخ كاامكان ب-

دوران چند مقامات پر موسلاد حار بارش کی تجی تو قع۔

ھوھ : 26 🚅 28 سپر کے دوران: موب کے چشر اطلاع شی موسم گرم اور خشک رہے کا اسکان ہے۔ تاہم میر بور خاص، تھر پار کر، عمر کوٹ اور گرد و نواح شیل جھٹر اتفاق میں اور گرری چیک کے ساتھ بارش کا امکان۔

مكندا (استادرا خياطي عماير:

Date: 20th September, 2024

Time: 16:30 PST

- موسلاد حاربارش کے باعث مری، کلیات ماشیرہ کو بستان، چرال، کلک باشتان، دیر، موات، شالک او شرو، صوافی، اسلام آباد اراد لینڈی، شال مشرقی، خلب اور تشمیر کے مقانی ندی ناوں می بان کے بہاؤش انسانے کا اسکان۔
 - موسلاد حدار بارش کے باعث اسلام آباد اراد لینڈی "کوجرانوالہ، الا بور، شیخہ پورہ، قسور اور سیالکوٹ کے تشیبی علاقوں شی اور بن فلڈ تک ہوسکتی ہے۔
 - لینڈ سائیڈ نگ کی وجہ ہے بالا ٹی خیبر پکٹو ٹھوا، مر کی گلیات، تشمیر اور گلٹ بلتشان کے طاقوں میں سو کیس بند ہوسکتی ہیں۔
 - آندهی اجگز پیلنے اور گرن چک کے باعث روزم ہے معولات متاثر ہوئے ، کمزور افرائر کھر (کے گھر ادیواریں، کل کے تھے، بل اور ڈز، گاڑیوں اور سوار چیش و نیے رہ کو گفتهان کاللہ یشہ۔
 - کسان حضرات موسمیاتی ویش گوئی کوید نظر رکھتے ہوئے اپنے معمولات ترتیب ہیں۔
 - 🔹 مسافر ول اور سیاح تعفرات سنر کے دوران پاد و مختلف دیں اور موسی مالات کے مطالب اپنے سنر کا انتقام کر بیراد دیار شوں کے دوران کر پاکٹی ہاتھ شکوار صور تمال ہے بیچنے کے لیے موسم کے بلاے میں آگا تی مامال کر بیرے

فوٹ: قام حفاقہ اوروں کو ''ارٹ ''مرینے اور کمی تا منظی دوائند سے بیٹے کے لیے قام خرود رکا اُفرادات کرنے کا ہوایت کی جاتی ہے۔

مزور ین مطولت کے لئے https://www.pmd.gov.pk/en/

Distributions:

- MS to PM, Islamabad
- 2. PS to Minister for Aviation Division
- 3. Secretary Aviation Division
- Chief Sec Punjab, KP, GB, Kashmir, Balochistan & Sindh
 Secretary Irrigation Punjab, KP, GB, Kashmir, Balochistan & Sindh
- 6. Secretary Agriculture Punjab, KP, GB, Kashmir, Balochistan & Sindh
- Chairman NDMA
- Chairman NHA
- IG Motorways
- DG's PDMA & SDMA
- 11. Secretary MOCC & Water Resources.
- Secretary National Food Security and Research
 Chairman FFC & IRSA
- 14. Director to Minister for MOCC
- 15. Chief Commissioner Islamabad
- 16. Commissioner Rawalpindi
- 17. Rescue 1122.
- 18. Directors RMC's & Electronic and Print Media.

تعان (گرمومیات) Ph 051-9250363-4